

Road Improvement Demonstration Program

Robert G. Lariviere, P.E. – AAA Michigan Traffic Engineer

What is the AAA Road Improvement Demonstration Program?

A public/private partnership designed to enhance traffic safety by reducing the frequency and severity of crashes at high risk urban intersections.



The Problem

- 8,500 people killed and 1 million injured nation wide in intersection crashes.
- 50% of all crashes in urban areas occur at intersections.
- Societal costs for intersection crashes are approximately \$40 billion.



Program Goals

- Reduce the frequency and severity of crashes (and claims) at high-risk urban intersections.
- Proposed changes must be low cost / cost effective
- Identify possible sites, conduct safety audits and reengineer high-risk intersections
- Achieve a minimum 2:1 benefit-cost ratio
- Encourage a proactive approach to traffic safety

Launch Date: 1996



Program History

- 1996 City of Detroit / AAA Michigan Agreement
- 1997 First three pilot project completed in Detroit
- 1998 to 2003 Almost 400 projects have been planned and/or implemented in Detroit, Grand Rapids, Port Huron & Bay City
- 2004 Initiated the AAA Wisconsin RIDP
- 2006 Release of the RIDP Toolkit

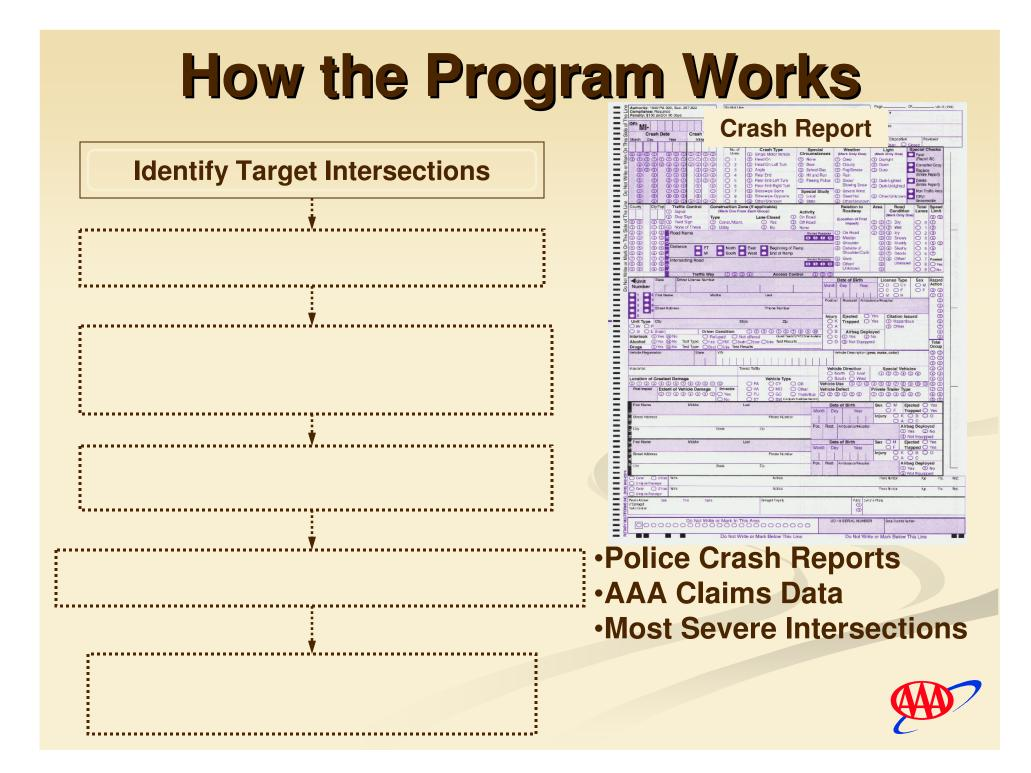
The Partnership

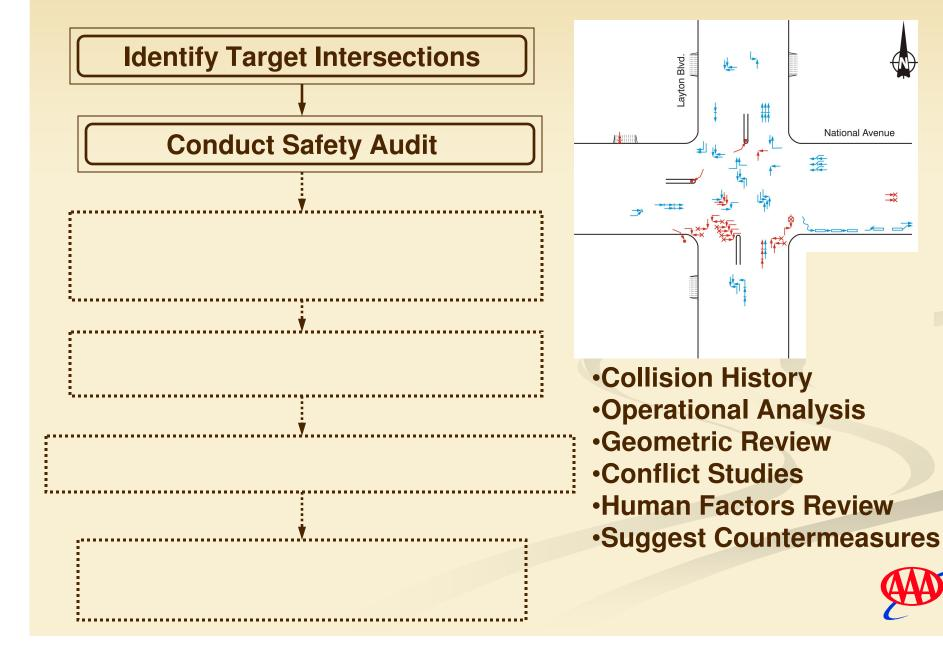


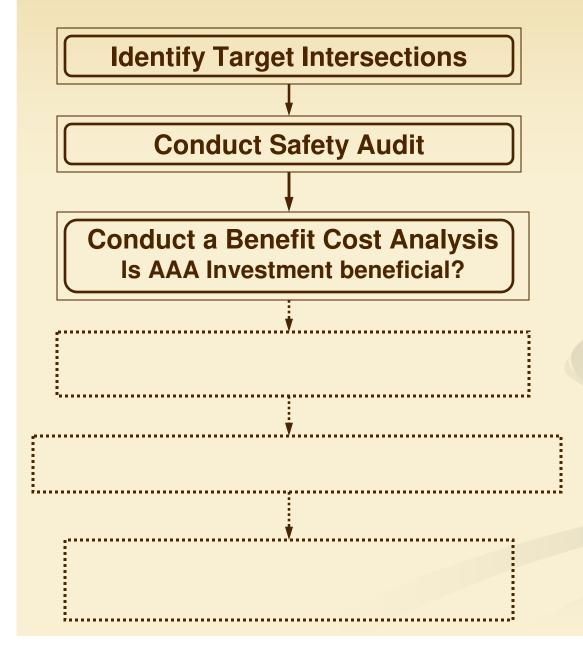
PROGRAM ACCOMPLISHMENTS

- 450 Locations studied in Michigan and Wisconsin
- Improvements made at 351 intersections
- 15 year societal savings projected at \$100 million in reduced medical care, emergency services, property damage and productivity losses due to fewer crashes at improved intersections





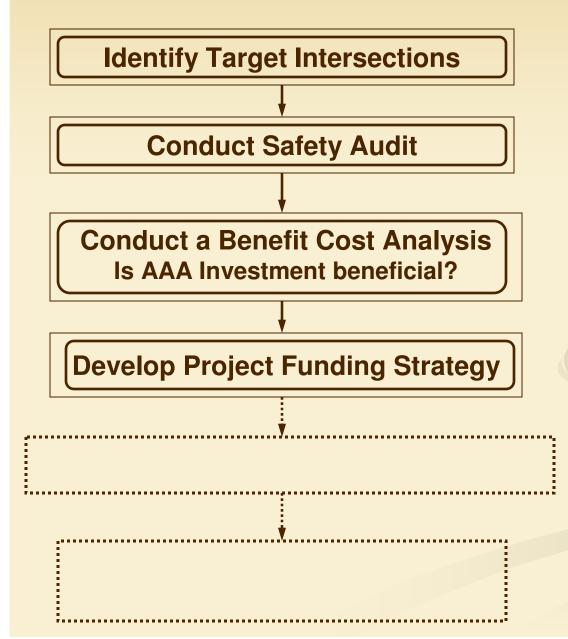






Minimum of 2:1 Benefit Cost Ratio over 2 Years

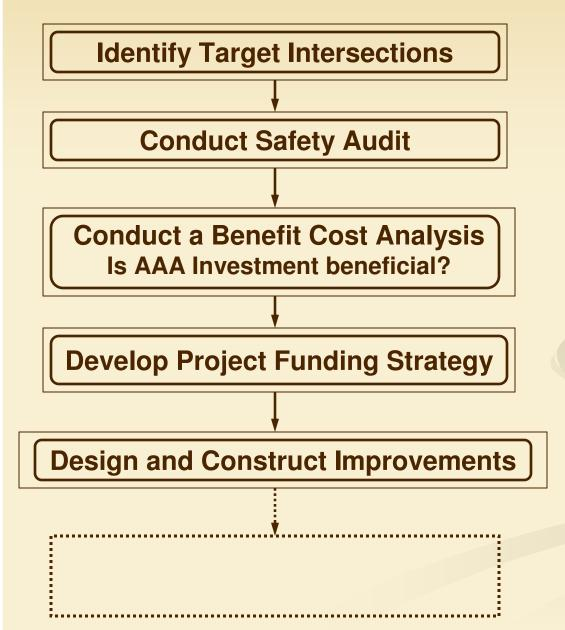






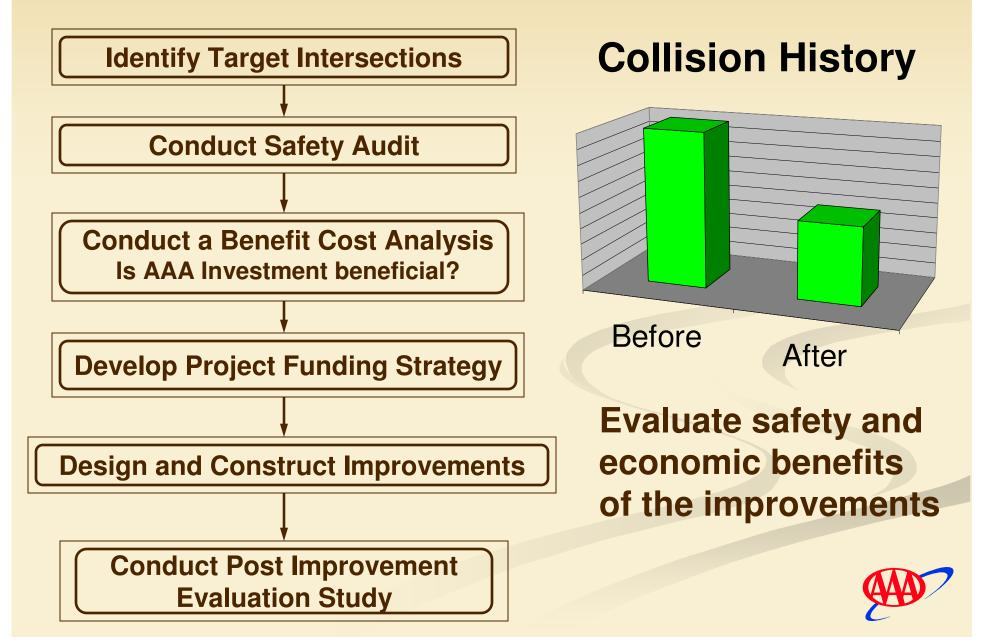
Develop cost sharing agreements with the project partners.













Seven Mile & Dequindre in Detroit After Improvements

Replaced the smaller signal lenses with larger and brighter 12" diameter lenses

Added a protected left-turn green arrow

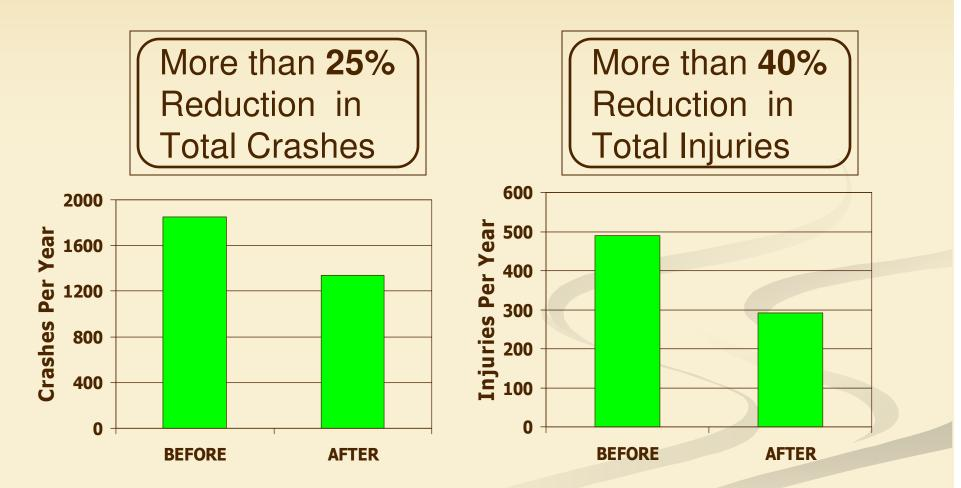
New dedicated left-turn lane



Eastern at Franklin in Grand Rapids Before Improvements

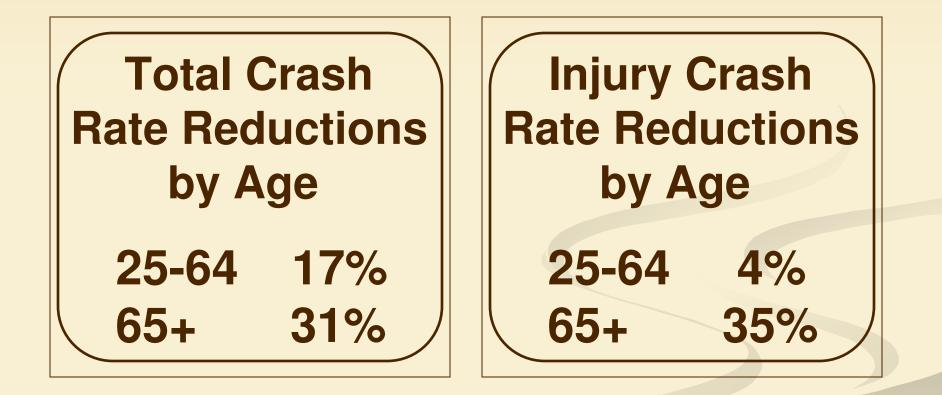
Eastern at Franklin in Grand Rapids After Improvements

Trends from 84 RIDP Intersections in Detroit & Grand Rapids



- Data includes a minimum of 24 months "before" and 12 months of "after" data
- Data Source: UD-10 Crash Reports provided by MI State Police, Detroit Police Dept. & GR Police Dept.

Impact on Senior Drivers Detroit, MI



- Crash data reflects 30 intersections on Woodward Avenue in Detroit, MI.
- Total crash rate and injury crash rate reductions are stated as crashes per registered driver.



RIDP Toolkit

- Designed for municipal leaders and planners
- Used to identify intersection safety problems
- Provides countermeasures that will positively impact these safety problems
- A template for action to implement needed changes in local jurisdictions

Enact tested real-world solutions



Program Awards

- 1998 Federal Highway Administrator's Safety Award
- 1998 National Association of Governors Highway Safety Representatives Safety Award
- 1999 Traffic Safety Association of Michigan Recognition Award
- 2001 SEMCOG/Metropolitan Affairs Coalition Joint Public Service Award
- 2003 AAA Public Affairs National Recognition
- 2004 Council of State Governments
- 2005 Michigan Governor's Traffic Safety Award



